TUESDAY, APRIL 9TH, 2024 • 1:00PM ELKS LODGE• SHENANDOAH, IA





IOWA'S PROFESSIONAL LAND AUCTION SERVICE ACROSS ALL OF IOWA IowaLandCompany.com info@iowalandcompany.com

LAND AUCTION FREMONT COUNTY, IA • 179.85 ± ACRES

lowa Land Company is honored to represent and offer this farmland owned by Strom Phyllis J Revocable Living Trust. This quality 3 tract farm is located just south of Riverton, Iowa in Riverton Township, Section 31, and Madison Twonship, Sections 2 & 3. The farm will be offered for sale as three tracts; 179.85+/- acres. **Tract 1** - 67.51 +/- Taxable Acres, 61.90 +/-Cropland Acres.

Tract 2 - 74.34 +/- Taxable Acres, 64.49 +/-Cropland Acres.

Tract 3 - 38.00 +/- Taxable Acres, 37.35 +/-Cropland Acres.

Cropland is leased for the 2024 cropping season, the Buyer(s) will receive real estate possession March 1st, 2025 per tenant's rights. The buyer(s) will retain the 2024 cash rent.

LAND BROKERS

Cody Skinner 515-443-6343 **Nick Skinner** 515-650-0974

SALE METHOD

The farm will be sold at live public auction with online and phone bidding opportunities for all buyers via buyer's choice mehtod.

FARM LOCATION

Tract 1 - Riverton Township, Section 31. Tract 2- Madison Township, Section 2. Tract 3 - Madison Township, Section 3.

FARM LEASE

The cropland is leased for the 2024 season. Full possession is March 1st, 2025 per tenant's rights. Buyer(s) will be entitled to the full 2024 farm income.

FARM CLOSING


Closing will be on or before May 15th, 2024.

FARM POSSESSION

Buyer will receive real estate possession at closing and full possession March 1st, 2025.



LEGAL TERMS Information provided herein was obtained from sources deemed reliable, but neither Iowa Land Company nor the Seller make any guarantees or warranties as to it's accuracy. All potential bidders are urged to inspect the property, it's condition, and to rely on their own conclusion. All sketches, dimensions, and acreage figures are approximate or "more or less". Any announcements made auction day by Iowa Land Company will take precedence over any previous printed materials or oral statements. Iowa Land Company and Seller reserve the right to preclude any person from bidding if there is any questions as to the person's credentials or fitness to bid.



TRACT 1

AGRICULTURAL INFORMATION

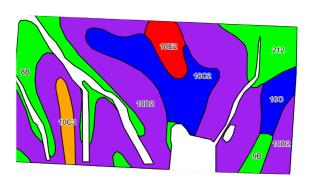
- 67.51 +/- Acres
- 61.90 +/- Cropland Acres
- 71.7 CSR2
- Established Waterways
- Rolling Farmland
- Century Farm
- 2.4 Miles Southwest of Riverton

LOCATION

Riverton TWP Section 31

PLC YIELD

Corn - 139 Soybeans - 42



67.51 ACRES

Area Symbol: IA071, Soil Area Version: 30								
Code	Soil Description	Acres	Percent of Field	CSR2 Legend	Non-Irr Class *c	CSR2**	CSR	
10D2	Monona Silt Ioam, 9 to 14 percent slopes, eroded	32.86	53.1%		IIIe	177.6	51.5	
10C2	Monona silt loam, 5 to 9 percent slopes, eroded	8.17	13.2%		IIIe	211.2	61.2	
8B	Judson silty clay loam, deep acess, 2 to 5 percent slopes	7.12	11.5%		lle	230.4	66.8	
212	Kennebec silt loam, 0 to 2 percent slopes, occasionally flooded	4.69	7.6%		Iw	228.8	66.4	
10EZ	Monona silt loam, 14 to 20 percent slopes	2.67	4.3%		IVe	153.6	44.5	
10C	Monona silt loam, 5 to 9 percent slopes	2.52	4.1%		IIIe	216.0	62.6	
9B	Marshall silty clay loam, 2 to 5 percent slopes	2.11	3.4%		lle	232.0	67.3	
10C3	Monona silt loam, 5 to 9 percent slopes, severly eroded	1.75	2.8%		IIIe	200.0	58.0	
Weighted Average						71.7	62	

**IA has updated the CSR values for each county to CSR2

*c: Using Capabilities Class Dominant Condition Aggregation Method





TRACT 2

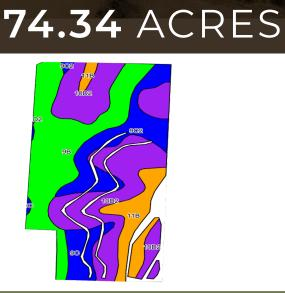
AGRICULTURAL INFORMATION

- 74.34 +/- Acres
- 64.49 +/- Cropland Acres
- 78.6 CSR2
- Nice Marshall Silty Clay Loam
- Century Farm
- 2.9 Miles Southeast of Riverton

LOCATION Madison TWP Section 2

PLC YIELD

Corn - 139 Soybeans - 42



Area Symbol: IA071, Soil Area Version: 30							
Code	Soil Description	Acres	Percent of Field	CSR2 Legend	Non-Irr Class *c	CSR2**	CSR
10D2	Monona Silt Ioan, 9 to 14 percent slopes, eroded	25.29	37.7%		IIIe	177.6	51.5
9B	Marshall silty clay loam, 2 to 5 percent slopes	20.59	30.7%		lle	232.0	67.3
9C2	Marshall silty clay loam, 5 to 9 percent slopes, eroded	9.67	14.4%		IIIe	211.2	61.2
11B	Colo-Judson silty clay loam, 0 to 5 percent slopes, occasionally flooded	7.62	11.4%		llw	216.0	62.6
9C	Marshall silty clay loam, 5 to 9 percent slopes	3.86	5.8%		IIIe	216.0	62.6
Weighted Average						78.6	67.7

**IA has updated the CSR values for each county to CSR2

*c: Using Capabilities Class Dominant Condition Aggregation Method





TRACT 3

AGRICULTURAL INFORMATION

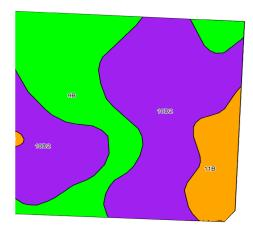
- 38.00 +/- Acres
- 37.35 +/- Cropland Acres
- 73.8 CSR2
- Nice Laying Compact Farm
- Century Farm
- 3.3 Miles Southeast of Riverton

LOCATION Madison TWP Section 3

PLC YIELD

Corn - 139 Soybeans - 42

38.00 ACRES



Area Symbol: IA071, Soil Area Version: 30								
Code	Soil Description	Acres	Percent of Field	CSR2 Legend	Non-Irr Class *c	CSR2**	CSR	
10D2	Monona silt loam, 9 to 14 percent slopes, eroded	21.46	55.9%		IIIe	177.6	51.5	
9B	Marshall silty clay loam, 2 to 5 percent slopes	12.74	33.2%		lle	232.0	67.3	
11B	Colo-Judson silty clay loams, 0 to 5 percent slopes, occasionally flodded	4.17	10.9%		llw	216.0	62.6	
Weighted Average						73.8	65.3	

 $^{\ast\ast}\text{IA}$ has updated the CSR values for each county to CSR2

*c: Using Capabilities Class Dominant Condition Aggregation Method



ABOUT US

Over the past 6 years, Iowa Land Company has assisted in selling 475 Iowa farms. Our focus is Iowa farmland with a strong digital presence in all 99 counties. Both local farmland buyers and farmland investors view our website over 500,000 times per year seeking Iowa farmland.

Our farmland auction platform has provided great success for selling clients over the years. Over the past two years, we have sold 200 farms totaling \$200,000,000 in volume. We are a farmland real estate company and helping connect buyers and sellers of lowa land is our specialty. Our team of land brokers combine years of real estate experience with the latest technology and marketing innovations to give you a modern real estate service unmatched in the Hawkeye State.

BRANDED IN LAND

2540 106TH ST. SUITE 201 URBANDALE, IA 50322



- FARMLAND LISTINGS
- FARMLAND AUCTIONS
- FAMILY OWNED COMPANY
- EXPERIENCED SALES TEAM
- SERVING ALL 99 COUNTIES
- NATIONAL MARKETING
- FARM APPRAISALS



INFO@IOWALANDCOMPANY.COM

<complex-block>

LAND AUCTION • FREMONT COUNTY, IA • 179.85 ± ACRES

TUESDAY, APRIL 9TH, 2024 • 1:00рм ELKS LODGE• SHENANDOAH, IA



VIEW AUCTION DETAILS AT IOWALANDCOMPANY.COM